

## Data Co-op Release Notes July 8, 2013

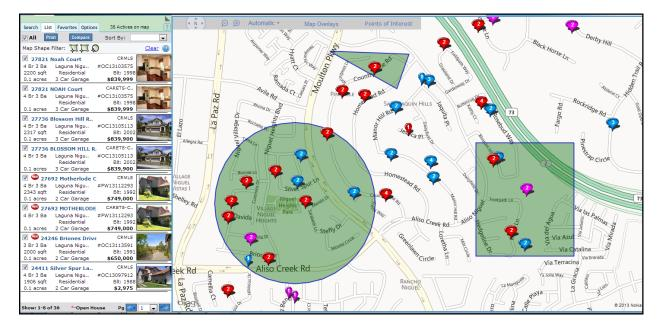
## Map Shape Filter

A new option available in the List tab called the "Map Shape Filter" allows users to draw shapes on the map to select and further filter down results.

In addition to the existing search options, users may create a polygon, rectangle or a circle around the desired filter area and the list will reflect those listings within the selected areas. This search option is only available when there are 500 or fewer properties on the map.

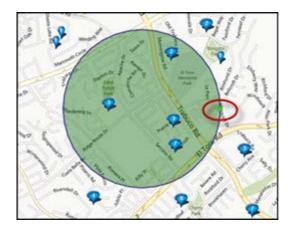


To draw your area, select the shape and click your starting point on the map. Move your mouse out to the desired coverage area and click again.



To edit, click anywhere inside the shape to display the editing markers around the border. Hover over the marker until it turns green and click on the green marker and make your changes.





Click the Clear link to remove all shapes that have been drawn

						2
Search	List	Favorites	Options	116 Actives	; on map	?
📄 All	Prir	nt Co	mpare	Sort By:		Ŧ
Map Shape Filter: 🎵 🎞 💭					<u>Clear</u>	0

## Compare Feature

We have enhanced the *Compare* feature in the list tab to allow you the flexibility to include listings in all statuses (Active, Under Contract, Sold, Off-Market) as well as unlisted properties in your Comparables report.

Once you filter your list, you can select properties you would like to compare by checking the box to the left of each property to be included, and clicking *Compare*.

					1
Search	List	Favorites	Options	35 Actives	on map ?
	Print	Co	mpare	Sort By:	•
Map Sh	ape Fi	lter: 🎵	Ц О		<u>Clear</u> 🕜
617	70 Kii	ngs Broo	k Ct	GLVAR	-
4 Br 3		Las Ve		#1321783	JAN BURN
3939 s	qft	Reside	ntial	Blt: 2002	-and Arrest
		3 Car G	arage	\$719,000	1
810	04 Tia	ara Cove	e Cr	GLVAR	*
5 Br 4	5 Br 4 Ba La		gas	#1353583	P . 04
4911 s	qft	Reside	ntial	Blt: 1996	
		3 Car G	arage	\$699,000	
☑ 61	57 Kii	ngs Broo	k Ct	GLVAR	The second sec-
5 Br 5			Vegas #1349235		AND DESCRIPTION
4682 s	qft	Reside	ntial	Blt: 2003	and the second s
		4 Car G	arage	\$699,000	



This selected set of properties will be displayed in a side by side comparison. The first property is always the subject property.

🖌 Return to Map 🏼 🍑 Pi	rint Consolidated Report	Save Comparables				
Enter ML Number	or Address of property to a	dd 📄 <u>Recently Vie</u> v	ved			
			Property	/ Comparisons		
		d b 🛛				
Property	Subject	1	2	3	4	5
Status	Active-Exclusive Right	Active-Exclusive Right	Pending Offer	Contingent Offer	Closed	Closed
MLNumber	1349428	1305776	1328220	1325752	1337049	1329006
Source	GLVAR	GLVAR	GLVAR	GLVAR	GLVAR	GLVAR
Address	2748 Port Of Call Dr	2816 Lakecrest Dr	5665 Coe Estates Ct	8105 Sapphire Bay Cr	8031 Springbuck Ct	8796 Lufield Ridge Ct
City	Las Vegas	Las Vegas	Las Vegas	Las Vegas	Las Vegas	Las Vegas
Zip/Postal Code	89128	89128	89149	89128	89129	89149
Neighborhood	Biscayne Bay	Lakeshore Amd	Parcel Map File 100 Page 15	Diamond Bay	Spring Creek Sub	Pinnacle Homes Silverstone
Elementary School	Eisenberg Dorothy	Kahre Marc	Darnell Marshall C	Kahre Marc	Allen Dean LaMar	Allen Dean LaMar
Middle School	Eisenberg Dorothy Molasky I	Kahre Marc Becker	Darnell Marshall C Edmundo Eddie Escobedo	Kahre Marc Becker	Allen Dean LaMar Leavitt Justice Myron E	Allen Dean LaMar Leavitt Justice Myron E
High School	Cimarron-Memorial	Cimarron-Memorial	Centennial	Cimarron-Memorial	Centennial	Centennial
Bedrooms	3	3	4	4	4	6
Full Baths	2	2	2	3	3	3
Partial Baths	1	1	2	1	1	2
Garage	2	2	3	3	3	3
# Stories	2	2	2	2	1	2
Assessed Value	\$218,017	\$299,843	\$360,811	\$416,674	\$470,349	\$389,420
Size (SqFt)	1,992	2,847	4,402	4,785	4,678	5,067

You can change your subject property by dragging one of the other properties to the first column or using the left and right arrows above the thumbnail. Properties can be removed by clicking the **X** located on the right side of the navigation bar above thumbnail.





At the top of the *Property Comparison* page you will see several changes and new options.

- In the search box you can enter a property address and select the tax record
- You may also type a listing number to retrieve a property from the MLS
- Click the *Recently Viewed* link and select from your list of recently viewed properties.

to Map	Inf Consolidated Rep	ort Save Com	paratika .		
Enter ML Number	or Address of property to a	id 💽 Recently Vi	iswed		
			Prop	erty Compariso	ns
	u (4.6) O	u g.p. (	o 46 o	4 9 D	-
	Be when a line	11,000	1000		
	MI LIN	and the	- AND		
Property	Subject		2	3	
Distance (miles)		128	0.60	0.60	
Status	Active	Tax Record	Active	Active	
MLNumber	OC13056457	N/A	OC13108543	OC13108499	
Source	CARETS MRMLS	Public Records	CARETS-MRMLS	CARETS-MRMLS	
Address	22215 EUCAL VPTUS Lane	24175 MCCOV RD	12WILLOWWW	10 WALLOW WWW	226
City	Lake Forest	LAKE FOREST	Lake Forest	Lake Forest	
Zip/Postal Code	82630	92630	92630	92630	
Elementary School			Lake Forest	Lake Forest	
Middle School			Semano	Serrano	
High School			Trabuco Hills	Trabuco Hills	0
School District		SADDLEBACK VLV	Saddleback Valley Unified	Saddleback Valley Unified	Sacide
Bedrooms	5	4	5	4	
Full Baths	3	2	4	3	
Partial Baths	1	1			

- We added two new fields to the Property Comparison report
  - Distance (from subject property)
  - o Source

Property Comparisons							
	🖉 🗅 🖂	d D 🛛	( D 🗵				
Property	Subject	1	2				
Distance (miles)	-	1.26	0.60				
Status	Active	Tax Record	Active				
MLNumber	OC13056457	N/A	OC13108543				
Source	CARETS-MRMLS	Public Records	CARETS-MRMLS				
Address	22215 EUCALYPTUS Lane	24176 MCCOY RD	12 WILLOW Way				
City	Lake Forest	LAKE FOREST	Lake Forest				

• Property address is now a hyperlink to the property gadget view

	Property Comparisons							
	🖉 🖒 🖂	d d 🖂	d d 🛛					
Property	Subject	1	2					
Distance (miles)		1.26	0.60					
Status	Active	Tax Record	Active					
MLNumber	OC13056457	N/A	OC13108543					
Source	CARETS-MRMLS	Public Records	CARETS-MRMLS					
Address	22215 EUCALYPTUS Lane	24176 MCCOY RD	12 WILLOW Way					
City	Lake Forest	LAKE FOREST	Lake Forest					

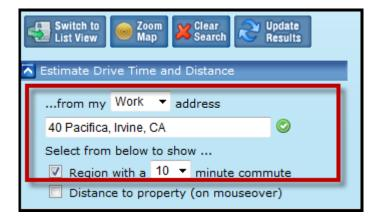


- Added the option to save the report as a PDF in the **Print** options page to be consistent with other report printing. The report includes a map of comparable properties.
- Added a *Consolidated Report* button for ease of use.

Meturn to Map	rint Consolidated Repo	ort Save Comp	arables	
Print 💿 Brows Options: 💿 Brows	Save er ⊚ as PDF			
		Recently Vie	ewed	
		Property C	omparisons	
		:: (	1 d d d 🗵	d d d d
Property	Subject	1	2	3
Distance (miles)	-	1.26	0.60	0.60
Status	Active	Tax Record	Active	Active
MLNumber	OC13056457	N/A	OC13108543	OC13108499
Source	CARETS-MRMLS	Public Records	CARETS-MRMLS	CARETS-MRMLS
Address	22215 EUCALYPTUS Lane	24176 MCCOY RD	12 WILLOW Way	10 WILLOW Way
City	Lake Forest	LAKE FOREST	Lake Forest	Lake Forest
Zip/Postal Code	92630	92630	92630	92630
Elementary School			Lake Forest	Lake Forest



The *Estimate Drive Time and Distance* feature on the *Search* tab has been enhanced to enable editing and list filtering with the drive time polygon.



The Drive time polygon is a computer generated map shape filter based on drive time estimates from your work or home address. Once the shape is generated users can click on the drive time polygon shape and drag corners and otherwise edit the shape. The list of properties is now filtered based on the revised shape giving users a list of properties that meet the revised criteria.

